NOAA NESDIS GOES Data Collection System Spacecraft and Ground System Overview April 2023 TWG



GOES Spacecraft Constellation

- GOES-16: Prime East S/C @ 75.2° W Longitude
 - Replaced G13 18 Dec, 2017
- GOES-18: Prime West S/C @ 137.0° W Longitude
 - Replaced G17 1 Jan, 2023
- GOES-17: Storage @ 105° W Longitude
- GOES-14: Storage @ 108.2° W Longitude
- GOES-13: Transferred to USSF to support the GOES Indian Ocean (IO) mission
 - Became operational 9 Sep 2020, renamed EWS-G1 (Electro-optical Infrared Weather System Geostationary)
- GOES-15: Currently drifting to Indian Ocean theater. Following arrival and checkout, it will become EWS-G2

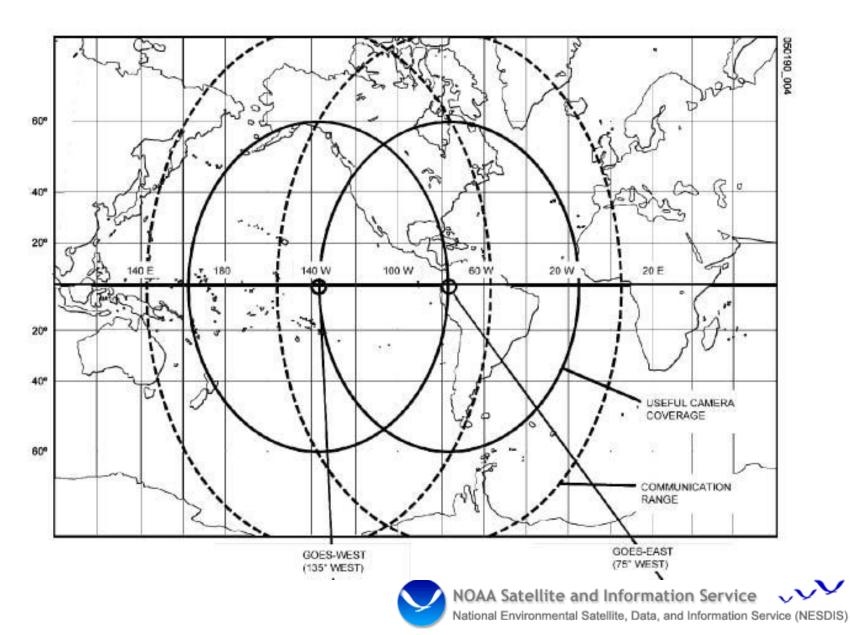


GOES U (19) Launch – Spring 2024

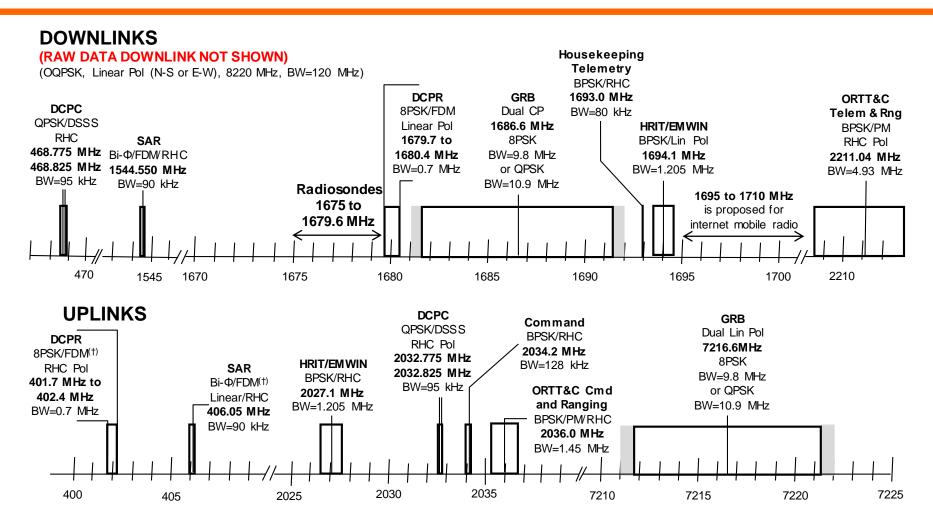
- NASA plans to launch GOES U, the fourth and final spacecraft in the GOES R series, in April 2024 from the Kennedy Space Center.
- Following a successful launch, orbit-raising, and post-launch testing period, GOES U will be renamed GOES 19 and join NOAA's fleet of operational GOES satellites.
- The Geostationary Extended Observations (GEOXO) satellite series will replace the GOES series by the early 2030's.



Current GOES Series Footprints



GOES R Frequency Plan

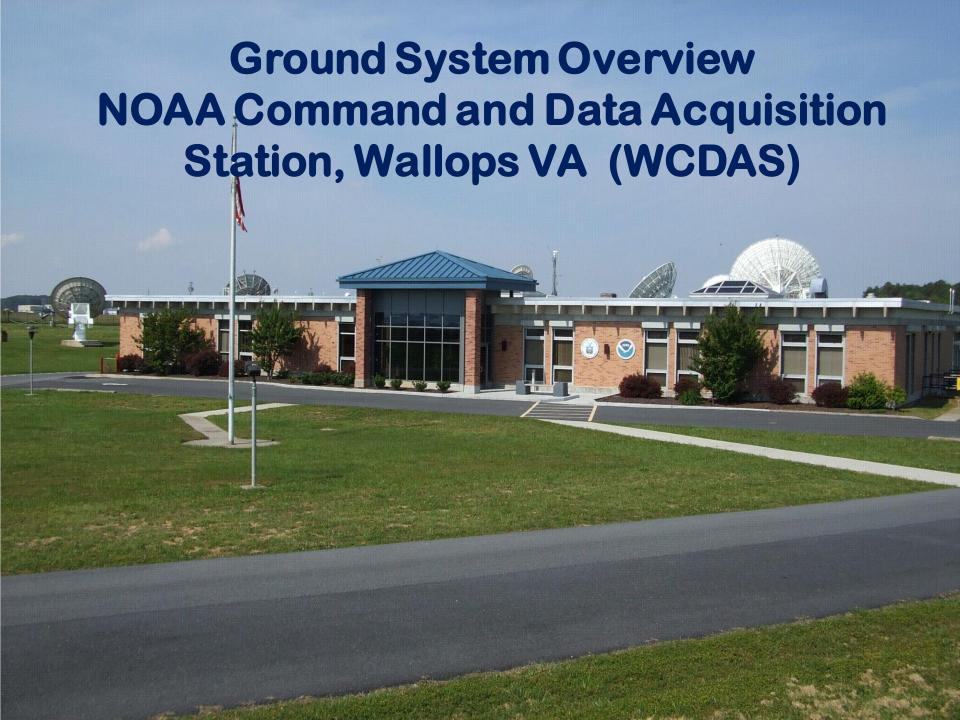


NOTES †: DCPR (8PSK) and SAR (Bi-Φ) are individual uplinks FDMed in the spacecraft transponder.

: Indicates possible extra GRB bandwidth for QPSK modulation







16.4m Hurricane Rated (HR) Parabolic Antenna

- Rx Capability
 - 1670-1695 MHz (L-band)
 - 2200-2240 MHz (S-band)
 - 8100-8350 MHz (X-band)
- Tx Capability
 - 2025-2050 MHz (S-band)
 - 7208-7225 MHz (X-band)
- There are currently three HR antennas at WCDAS (HR4, HR5, and HR6) and three at CBU (HR7, HR8, and HR9) capable of supporting the GOES R series spacecraft.
- Two legacy HR antennas at WCDAS (HR1 and HR2) are currently undergoing upgrades/enhancements to facilitate GOES R support. Upgrades currently scheduled for completion Spring 2023.



DCS Primary Pilot Antennas – 401.85 MHz WCDAS



NESDIS GOES Backup Sites

- GOES Consolidated Backup (CBU)
 - Located in the I-79 Technology Park in Fairmont, WV
 - Provides full mission backup capability for GOES 14-18 with the exception of a DCS receive ground system.
 - Provides the Backup DCS Pilot at 401.7 MHz
 - Installation of 3.8m Backup Pilot antennas completed in Sept 2022.
- NOAA Satellite Operation Facility (NSOF)
 - Located in Suitland, MD
 - Currently holds the backup DCS receive system, including DAMS-NT, DADDS, and LRGS.
 - Tentative plans to move all DCS backup ground equipment to CBU scheduled for 2024 following the GOES U launch.



NOAA Satellite Operations Facility, Suitland Md (NSOF)

- Four 9.1m parabolic antennas (N1, N2, N3 and N4) in support of the GOES R series spacecraft.
- Rx Capability
 - 1670-1710 MHz (L-band)
- L-band Rx-only capability provides limited support.



NOAA Consolidated Backup (CBU), Fairmont WV



Backup Pilot Antennas – 401.7 MHz CBU



CBU Backup Pilot Antenna Upgrade







In Sept. 2022, NOAA replaced the existing omni-directional backup pilot uplink antenna installed on the roof of CBU with two 3.8m parabolic antennas similar to the primary pilot uplink antennas at WCDAS.

CBU Backup Pilot Antenna Upgrade cont.

- Parabolic antennas provide increased signal stability and enhance system redundancy.
- Antenna and shelter installation was completed in March 2022.
- Operational implementation of the new antennas occurred in September 2022.
- No DCS message traffic interruption expected during antenna transition.



Red "X"s indicate planned location of new backup pilot antennas.

NOAA GOES DCS Data Services

NOAA/NESDIS provides both terrestrial and direct broadcast methods of GOES DCS message data dissemination from two facilities; the prime system is at the Wallops CDAS while the backup is at the NSOF. Wallops Operations monitors and controls both systems. The DCS supports the following dissemination services:

- National Weather Service Telecommunication Gateway (NWSTG)
 - WMO Header service from Wallops or NSOF DADDS
- Local Readout Ground Station (LRGS)
 - DCS message distribution service from/with Wallops, EDDN & NSOF utilizing the OpenDCS software in a client-server model.
- High Rate Information Transmission (HRIT)
 - GOES R Series link, DCS data from Wallops or NSOF DADDS
- DCS Administration and Data Distribution System (DADDS)
 - Supports message ingest, processing and distribution and provides system administration functionality.



DCS National Weather Service Telecommunication Gateway (NWSTG)

- DCS messages processed are embedded with a World Meteorological Organization (WMO) header and then sent to the NWSTG for distribution.
- WCDAS and NSOF systems are both providing DCS data to the Gateway. This enables the Gateway to select which stream to disseminate, with the default being Wallops is Prime.
- Data customers using the NWSTG are largely unknown.



Local Readout Ground System (LRGS)

- NOAA Wallops CDAS hosts 2 LRGS,
 - CDADATA:
 - LRGS Address; cdadata.wcda.noaa.gov
 - DRGS input from Wallops East & West DAMS NT demodulator applications, Primary & Backup
 - DDS Primary is NLRGS1, DDS Backup is EDDN1
 - CDABACKUP:
 - LRGS Address; <u>cdabackup.wcda.noaa.gov</u>
 - DRGS input from Wallops East & West DAMS NT demodulator applications, Primary & Backup
 - DDS Primary is CDADATA, DDS Backup is EDDN2
- NOAA Suitland NSOF hosts 2 LRGS,
 - NLRGS1:
 - LRGS Address; nlrgs1.noaa.gov
 - DRGS input from NSOF East & West DAMS NT demodulator applications, Primary & Backup
 - DDS Receive Primary is NLRGS2, DDS Receive Backup is CDADATA
 - NLRGS2:
 - LRGS Address; <u>nlrgs2.noaa.gov</u>
 - DRGS input from NSOF East & West DAMS NT demodulator applications, Primary & Backup
 - DDS Receive Primary is EDDN2, DDS Receive Backup is CDADATA

High Rate Information Transmission (HRIT)

- HRIT is a GOES R series broadcast that provides the following services:
 - Reduced resolution Imagery Data
 - Emergency Managers Weather Information Network (EMWIN)
 - Data Collection System (DCS) messages
- GOES East & West DCS data is provided by the DADDS for inclusion in the GOES
 East and West HRIT broadcasts.
- GOES HRIT services can be supported by a 1m to 1.2m receive antenna system.
- For more information on the GOES HRIT system:
 - https://noaasis.noaa.gov/GOES/HRIT/about_hrit.html
 - https://www.goes-r.gov/users/hrit.html

DADDS Webservers https://dcs1.noaa.gov/





DADDS Webservers System Information

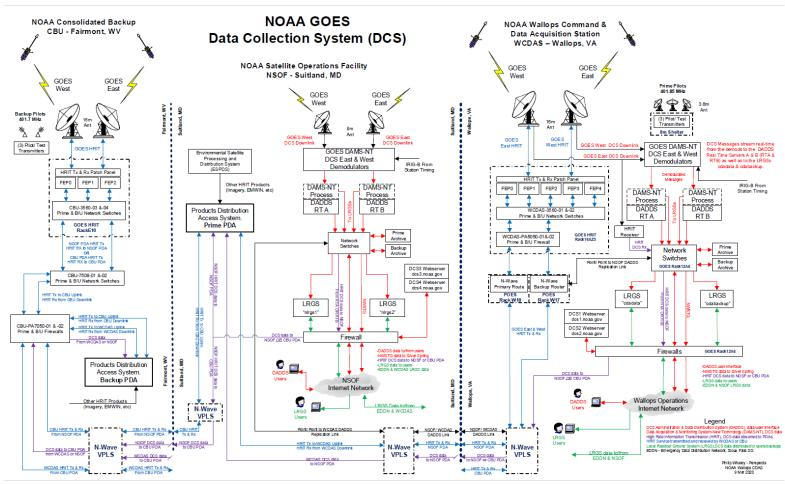


DCS Administration and Data Distribution System (DADDS) NOAA's System for Managing and Providing Access to Data from GOES DCS > Help Desk 24/7 Operations **DADDS System Information** DCS Channel Information > System Information Frequently Asked Question (PDF) • 2012 . GOES C\$1 Channel Frequencies (PDF) . Mar 2000 Program Information Web Interface User's Guide (PDF) • 2011 GOES CS2 Channel Frequencies (PDF) • Jun 2009 > DADDS File Downloads DAPS Parameters & SHEF Codes (PDF) • 2005 International DC\$ Channel Definition (PDF) • Oct 2009 · GOES DCS Pilot System (PDF) · Jun 2013 04/28/2020 13:01 UTC pdts_compressed.txt Certification Information Program Information chans by baud.txt - GOES DCS Certified Manufacturers List (PDF) - Feb 2014 - GOES DCS Program Information • N/A Wallops Webservers - GOES DCS Certification Standard V2.0/CS2 (PDF) - Jun 2009 GOES DCS TWG Meeting Minutes • N/A des1.no22.gov - GOES DCS Certification Standard V1.0B/CS1 (PDF) • Mar 2000 - GOES DCS System Use Agreement (PDF) • N/A des2.noaa.gov GOES DCS Certification Standard 100BPS -RETIRED- (PDF) • Feb 2000 GOES DCS Policies and Procedures (PDF) • May 1998 - International User Guide & Certification Standard (PDF) • Oct 2003 - NOAA Technical Memo NESDIS 40 (PDF) • Mar 1994 > NSOF Webservers - NOAA Policy on Use of Certified Transmitters (PDF) • May 2011 des3 nosa gev dcs4.noaa.gov System Diagrams LRG\$ Information . NOAA DCS System Diagram (PDF) • Mar 2020 . LRGS Client User's Guide (PDF) • Feb 2016 >> LRGS Status · GOES DCS Pilot System Diagram (PDF) · Apr 2018 LRGS Client Software Download • Feb 2016 > LRGS Deadlines GOES HRIT (PDF) • Mar 2020 DCP Data Service (DDS) Protocol Specification • Feb 2016 Password Implementation HRIT Information DAMS-NT Information HRIT Format Update Specifications (PDF) • Dec 2018 DAMS-N1 Interface Specification V8.2 • April 2020 August 17, 2016 . HRIT Format Update Sample Files . #1 . #2 . #3 . Dec 2018 . HRIT Quarterly Meeting Slides 2018 (PDF) . Apr . Sept . Dec . Related Links >> Satellite Conference 2017 General Information Website Help Information . GOES 13/14 Frequency Offset Analysis (PDF) • Aug 2009 Online SUA Submission & DADDS Access • Mar 2018 >> DCS Newsletter - Dec. 2010 · Final DCS Filter Study Report, Rev. C (PDF) · Jan 2006 DADDS Website Training Presentation • Mar 2018 >> Satelite Operations GOES High Data Rate Transition Plan • War 2004 How To: Updating PDT Records • Mar 2018 GOES-13 DCPI and DCPR Technical Updates • 2006 How To: Create & Use Filters • Mar 2018 · GOES DCS System Characterization Report (PDF) · Jun 1998 . How To: Pin Code Password Reset . Mar 2018 GOES DCS Operations Plan (FCM-P28-1997) (PDF) • Aug 1997 DAPS User's Telnet/Dail-in Manual • Sept 1990 DROT User Manual • Apr 1991 Old DROT Maintenance Manual • Apr 1991 . HDR Flyer-GOES DCS High Data Rate Transition Ended • May 2013 TWG Information TWG Meeting Information • April 2018 Website Training Presentation • April 2019

Privacy Act Statement | FOIA | Information Quality | Disclaimer | Commerce.gov | USA.gov | Ready.gov | Contacts | Contact Webmaster



NOAA DCS System Diagram



NOAA Wallops CDAS DCS Support Contacts

- Wallops Help Desk: 757-824-7450, wdcs@noaa.gov
 - > 24/7 Technical Support for DCS, LRGS, DADDS, HRIT
- Travis Thornton: 757-824-7316, joseph.t.thornton@noaa.gov
 - WCDAS Operations Supervisor
 - DCS Operations Team Lead
- Matthew Sullivan: 757-824-7360, matt.g.sullivan@noaa.gov
 - DCS RF Systems Specialist
 - WCDAS Frequency Spectrum Manager

Acronyms

- NOAA: National Oceanic and Atmospheric Administration
 - Office/Agency of the Department of Commerce.
- NESDIS: National Environmental Satellite, Data, and Information Service
 - Line office of NOAA
- OSPO: Office of Satellite and Product Operations
 - Suitland MD, Wallops VA, Fairbanks AK, College Park MD
- NSOF: NOAA Satellite Operations Facility, Suitland, MD
- WCDAS: Wallops Command and Data Acquisition Station, VA
- **GEOXO**: Geostationary Extended Operations
- GOES: Geostationary Operational Environmental Satellite
- CBU: Consolidated Backup Facility, Fairmont, WV
- DADDS: Data Collection System (DCS) Administration & Data Distribution System
- DRGS: Direct Readout Ground System
- LRGS: Local Readout Ground System
- HRIT: High Rate Information Transmission, GOES R Series (G16)
- NWSTG: National Weather Service Telecommunications Gateway



Thank you for your attention.

Questions?

